

## Friday 20 November 2020 - Afternoon

# GCSE (9–1) Geography B (Geography for Enquiring Minds)

J384/03 Geographical Exploration

Resource Booklet

Time allowed: 1 hour 30 minutes



### **INSTRUCTIONS**

· Do not send this Resource Booklet for marking. Keep it in the centre or recycle it.

### INFORMATION

· This document has 8 pages.

Fig. 1 – Map of Indonesia showing the earthquake on  $28^{th}$  September 2018

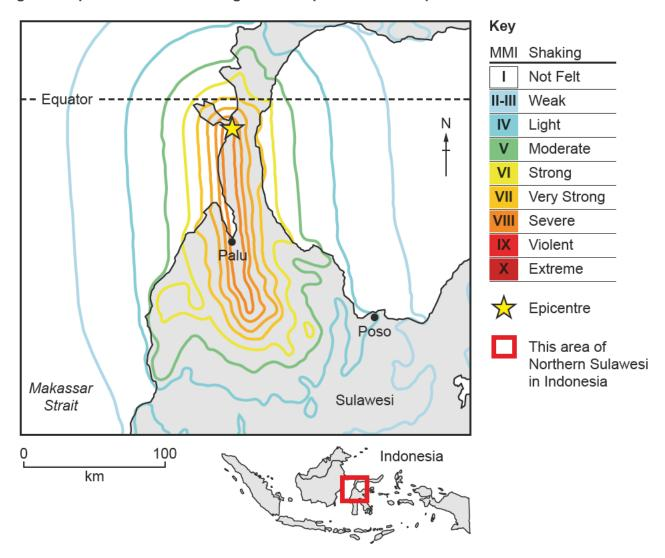


Fig. 2 – Tsunami impact map for Northern Sulawesi, Indonesia

Adapted from 'Potential Disaster Impact: Tsunami of Mw=7.40 in Indonesia' from J R Patton, R Stein, W Sevilgen, 'Tsunami in Sulawesi, Indonesia, triggered by earthquake, landslide, or both', www.temblor.net, Temblor, 3 October 2018. This content has been removed due to third party copyright restrictions. Link to material: https://temblor.net/earthquake-insights/tsunami-in-sulawesi-indonesia-triggered-by-earthquake-landslides-or-both-7825/		

Fig. 3 – Infographic showing the impacts of and responses to the tsunami in Sulawesi, Indonesia

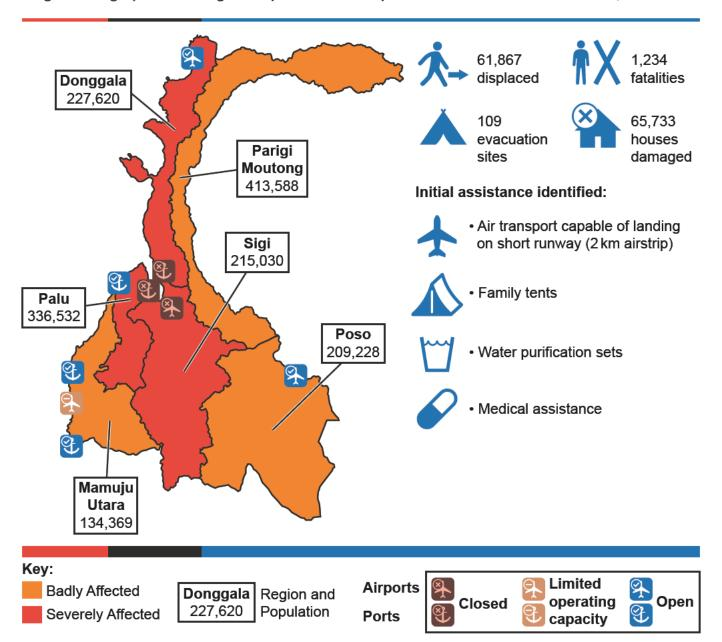
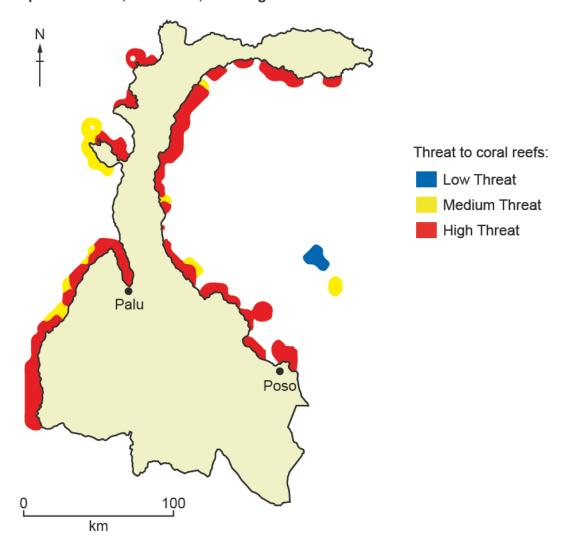


Fig. 4 – Map of Sulawesi, Indonesia, showing the location of and threat to coral reefs



#### Fig. 5 – A factfile about uses of coral reefs in Sulawesi, Indonesia

Sulawesi is surrounded by narrow areas of shallow seas, separated from each other by areas of very deep ocean. This is the perfect environment for coral reefs to form and there are over 2000 km of reefs in the area. Some of the reefs around Sulawesi stretch for hundreds of kilometres without a break.



Northern Sulawesi is known as one of the best diving locations in the world and local people have set up dive resorts for tourists. The majority of dive resorts encourage divers to help to restore and protect the coral, however diving equipment can harm the coral if not used correctly.

The Crown of Thorns starfish is one threat to the coral reef as they eat the coral. In some parts of the seas around Sulawesi, there were up to 30 starfish per diving location.





In 1998, there were reports of widespread coral bleaching in Sulawesi caused by seas becoming warmer. The coral bleaching seems to have reduced, as there is more protection in the area, though this is still a high risk due to climate change.

Fishing is a major part of the economy in Sulawesi with many villages totally reliant on the fishing industry. The fuel from fishing boats and the use of nets that get caught on the coral can cause a lot of damage.



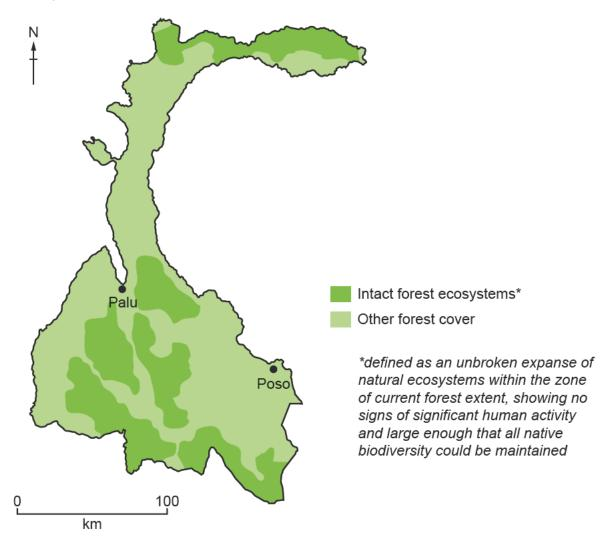
Fig. 6 – Key statistics tables for the Sulawesi rainforest and the economy of Indonesia

Table A – Sulawesi rainforest coverage in square kilometres (km²)		
Total Land Area	174 849 km <sup>2</sup>	
Total Tree Coverage in 2000	147 074 km <sup>2</sup>	
Total Tree Coverage in 2010	145 451 km <sup>2</sup>	
Total Tree Coverage in 2018	136 120 km <sup>2</sup>	

Table B – Estimated potential economic value of the Sulawesi rainforest per square kilometre (km²)		
Logging	\$6250	
Farming	\$3570	
Palm Oil Production	\$35 000	
Ecotourism	\$5480	

Table C – Economy of Indonesia Gross Domestic Product (GDP)		
GDP in 2000	\$165 billion	
GDP in 2010	\$755 billion	
GDP in 2018	\$1042 billion	

Fig. 7 - Tropical rainforest cover in Sulawesi, Indonesia





#### Copyright Information

OCR is committed to seeking permission to reproduce all third-party content that it uses in its assessment materials OCR has attempted to identify and contact all copyright holders whose work is used in this paper of avoid the issue of disclosure of answer-related in ormation to candidates all copyright acknowledgements are reproduced in the OCR Copyright Acknowledgements Booklet his is produced or each series of examinations and is reely available to download from our public website (www.ocr.org.uk) attention to reproduce the interval of the interval

OCR has unwittingly ailed to correctly acknowledge or clear any third-party content in this assessment material OCR will be happy to correct its mistake at the earliest possible opportunity

For queries or urther in ormation please contact he OCR Copyright eam he riangle Building Sha tesbury Road Cambridge CB2 8EA

OCR is part of the Cambridge Assessment Group Cambridge Assessment is the brand name of University of Cambridge Local Examinations Syndicate (UCLES) which is itself a department of the University of Cambridge